Cameron Run Park Planning Process and Conceptual Design

Eisenhower Partnership Stakeholder Meeting Tuesday, February 21, 2017





Agenda

- Welcome and introduction
- Project Overview and Goals
- Cameron Run Park Background
- Discussion
- Small Group Work
- Reporting Out and Next Steps





Key Team Members







John Fennell, PLA, LEED GA

Project Manager Landscape Architecture and Urban Design

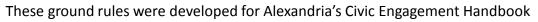
Diana Hartman, AICP

Park Planning Senior Planner Ken Mobley Public Engagement Director of Alexandria Planning



Meeting Ground Rules

- Everyone's opinions are important and valid
- Meetings will begin and end on time
- Follow the agenda, please stay on topic
- Be respectful and courteous avoid dominating the conversation
- Questions are welcomed
- Please silence cell phones and other mobile devices







Goals of the Process

- Make sure that the community has a comprehensive understanding of the project and site issues
- Collect/Understand/Communicate the different viewpoints of the Community
- Make Recommendations to Recreation, Parks and Cultural Activities as to the <u>Highest and Best use for the Cameron Run</u> <u>Park</u>

























Understanding Cameron Run Park LEASE





- Land owned by City of Alexandria
- Leased to NOVA Parks (then NVRPA) in 1981
 - 40 year lease for \$10.
- City pays \$4.60 per resident to NOVA Parks to be a member = +/- \$670,000 per year
- Lease amended in 1991 and 2002 to reduce area from original 53 acres to current 25.8 acres
- NOVA Parks lease set to expire in 2021
- 2016 NOVA Parks proposes 20 year lease extension



Understanding Cameron Run Park ZONING



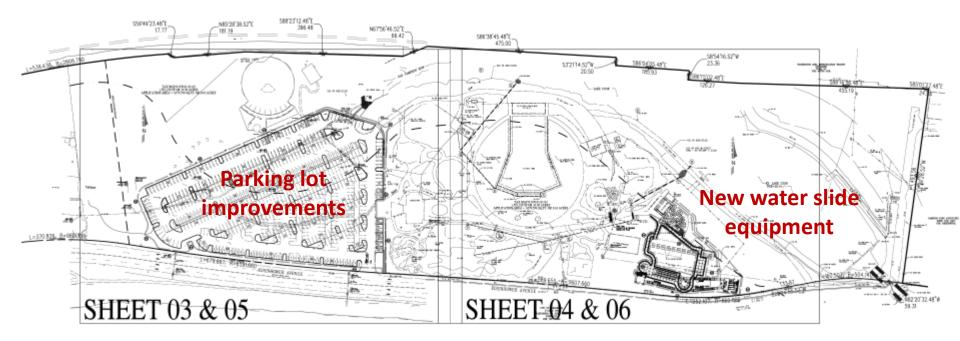
- Park is in a Public Open Space Zone (POS)
 - To preserve and enhance Alexandria's publicly owned open space
 - To protect the natural and developed amenities they possess
 - Allow only development which respects and is consistent with those amenities
- Permitted uses natural unimproved areas, improved outdoor recreational areas.
- Special Permit Rec buildings, mini golf, amphitheaters, refreshment stands, etc.



NOVA Parks DSUP – proposed improvements



 2014 NOVA Parks proposes improvements and changes to Cameron Run – Plan approved by City





Cameron Run Park - RPA

- RPA = Resource Protection Area created 1988 City mapped 1992
- Sensitive environmental corridors intended to be preserved in a natural condition
 - Defined as a 100 ft. buffer from streams with perennial flow
- RPAs are a key component of The Chesapeake Bay Act program
 - designed to improve water quality in the Chesapeake Bay and its tributaries by requiring the use of effective conservation planning and pollution prevention practices when using and developing environmentally sensitive lands
- All exceptions to the Resource Protection Area requirements must go through a public hearing process



Cameron Run Park - RPA

RPA Area: 14.0 acres

BUILT PRAINE

Site Total: 25.8 acres

Site minus RPA: 11.8 acres




40. 1. 40

Michael Baker urban design studio



Cameron Run AreaCoordinated Park andOpen Space PlanApproved Jan. 15, 2015





Cameron Run Park – RPA + Passive Recreation Areas



















Michael Baker NTERNATIONAL



DESIGNATED URBAN FISHERY





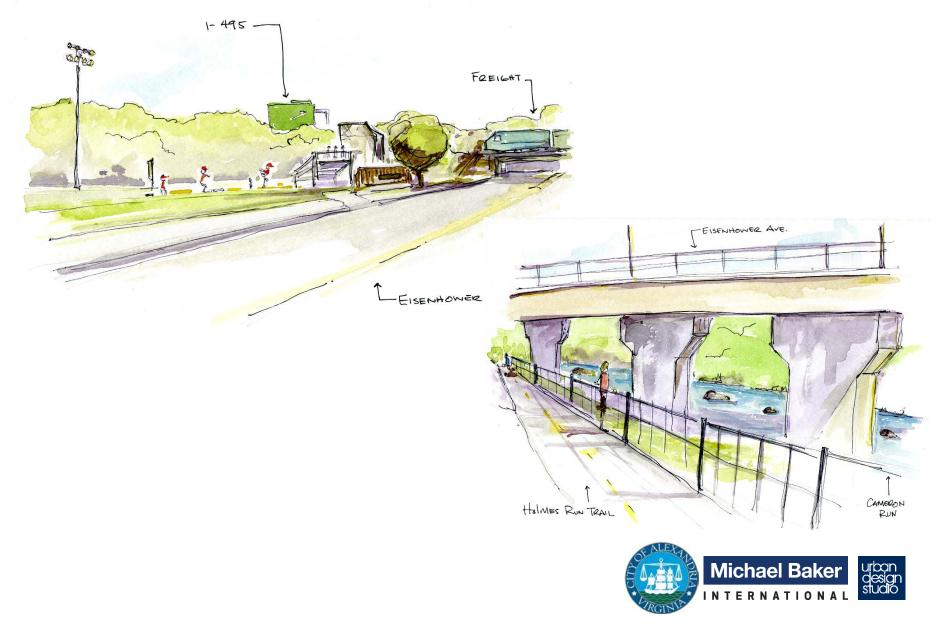


Understanding Cameron Run















Michael Baker



Hensley Park – existing conditions





Related Plans



City of Alexandria, Virginia Recreation, Parks, and Cultural Activities Park Planning, Design & Capital Development



Cameron Run

Watershed Management Plan




Final



Prepared by Versar, Inc.

Fairfax County Stormwater Planning Division Department of Public Works and Environmental Services

Timest



City of Alexandria Urban Forestry Master Plan









Hensley Park Proposed Plan

500 Feet

250

From the Citywide Parks Improvement Plan 2014

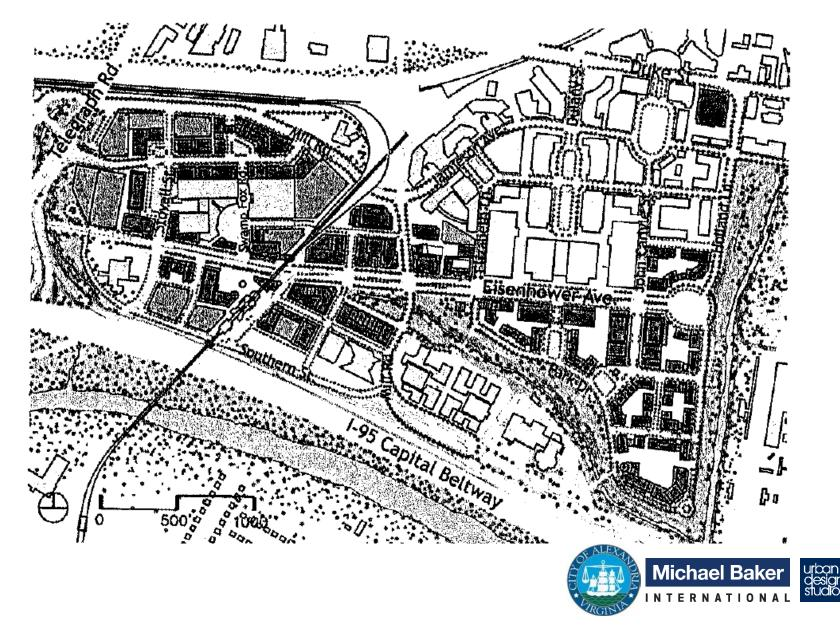


Eisenhower West Plan





Eisenhower East Plan





What are your concerns about Cameron Run Park?





What are the impacts to the businesses from Cameron Run Park?

- Benefits?
- Drawbacks?





What changes or additions would you like to see to the park? Why?





How could the park better serve the needs of the Eisenhower Avenue community?







- Group Discussion at Maps
- Group reporting



